

## **Christopher Matthew Lopez**

Christopher Matthew Lopez, 27, entered the Kingdom of the Lord on July 16, 2021. Christopher was born on July 22, 1993 to Christopher Lopez and Leslie Burns. Chris is survived by his mother, Leslie Burns (Alex

## Superior Funeral Home

Serving all of your Funeral, Memorial, Cremation and Pre-Planning Needs

> www.superiorfuneral.com 379 South Ray Road, Superior (520) 689-2692

> > Rob Bulman, Owner

Dedicated to providing services to the families of the Copper Corridor with care and compassion

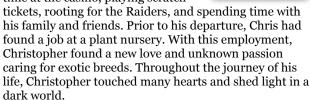
Huerta); father, Christopher Lopez (Jill Corona); his siblings, Angel, Jaiden Rae, Trystan and Andon; and his grandmothers, "Gima" Mary Burns (Jimmy) and "Nana" Mary Helen Lopez. Aunts and uncles, including Lorraine (Gibby) Salazar, Cladia Cruz, Dina (Joe) Montano, Jeannine Burns (Roy), Buck Burns (David) and Phillip Romero, grieve heavily at the loss of their nephew. He is also deeply mourned by his cousins, Ashley, Jojo, Nikki, Chelsea, Gabbi, Danni, Mason, Mikey, Gage, Brooke, Joseph, and Jojo as well as his best friends Erin and Janifer Amparano. Numerous extended relatives and friends have also been impacted by the loss of this incredible soul.

Christopher is preceded in death by his sister, Destiny Cheyenne; "Gimpa" Pete Burns; Tata Tony Lopez; and Tio Joey Lopez.

Christopher grew up very kind, generous, and compassionate – these three are among the many great qualities Christopher carried into his adulthood. Chris

always put the needs of others before his own regardless of the battles he personally faced. Chris is remembered for his consistent and unconditional love to anyone who crossed his path. Memories of Chris often include his infectious laugh and knee-slapping jokes.

Christopher enjoyed spending time at the casino, playing scratch



A visitation will be held on Saturday, July 31, 2021 3-5 p.m. at Griffith Mortuary Chapel in Kearny, AZ.

## The Superior Sun

Publisher......James Carnes General Manager..... Michael Carnes Managing Editor ...... Jennifer Carnes Copy Editor......Arletta Sloan Reporter......Mila Besich-Lira Reporter.....Nathaniel A. Lopez Reporter/Photographer......Lauren Carnes

#### Email:

jenniferc@MinerSunBasin.com; cbnsun@MinerSunBasin.com; michaelc@MinerSunBasin.com

## www.copperarea.com

Find us at Facebook.com/CopperArea Follow us at twitter.com/CopperAreaCom

Published each Wednesday in Superior, Arizona by Copper Area News Publishers. Subscription rates in advance: \$35.50 per year or \$31.50 for 6 months in Pinal County; \$40.50 per year or \$36.50 for 6 months elsewhere in the U.S. Change of address should be sent to the publishers at P.O. Box 579, Kearny, AZ 85137.

Member: Arizona Newspaper Association

Second class postage is paid at Superior, Arizona. Postmaster: Address changes to The Superior Sun, P.O. Box 579, Kearny, AZ 85137.

> Telephone (520) 363-5554 Fax (520) 363-9663

"There are numerous countries in the world where the politicians have seized absolute power and muzzled the press. There is no country in the world where the press has seized absolute power and muzzled the politicians"

-David Brinkley

## Superior Police Report

Items are given to The Superior Sun by the **Superior Police Department and reflect** information available at the time the report is compiled.

Activity listed July 4-July 17.

Monsoon Mechanical LLC

Service • Installation • Maintenance Licensed - Bonded - Insured

(480) 229-8966

Ike Martinez www.MonsoonMechanical.com block of Stansberry Ave. and charged with possession of narcotic drugs and possession of drug paraphernalia. She was also arrested on four Pinal County warrants, a Mesa Police Department warrant and a Maricopa County warrant. She was transported and booked into the Pinal County Jail in Florence.

#### July 6

Theft was reported in the 400 block of Main St.

Theft was reported in the 300 block of Magma Flats St. Danton L. Velasquez, 31, Superior, was arrested in the 100 block of Copper St. charged with violation of court order. He was transported and booked into Pinal County Jail.

#### July 8

Assault was reported in the 1000 block of Western Ave. July 9

Alfredo D. Martinez, 31, Superior, was arrested in the 200 block of Palo Verde Dr. and charged with violation of court order/DV (Domestic Violence) and disorderly conduct/DV. He was booked into Pinal County Jail in Florence.

#### July 12

Accident without injury was reported in the 200 block of Kellner Ave.

#### July 13

Burglary was reported in the 700 block of Simpson St.

Accident without injury was reported in the area of Main St. and Stone Ave.

#### July 15

Daniel L. Berenguer, 30, Calexico, was arrested in the 1000 block of US 60 and charged with possession of dangerous drugs, possession of drug paraphernalia,

Continued on page 7



## GREAT SAVINGS AT SAVE MONEY MARKET

**PRICES GOOD 7/28/21 THROUGH 8/10/21** 

# WE FEATURE BEEF 48 BRAND ALL-NATURAL GROWN BEEF.

## THE MEAT CONTAINS: NO GROWTH HORMONE OR ANTIBIOTICS.

THE BEEF IS FROM ALL
LOCAL ARIZONA
RAISED & GROWN HERDS.



All Beef Hamburger Patties\$3.99/lb	
Lean • Great to Grill	

Beef Ranch Chuck Steaks......\$4.99/lb

Boneless Shoulder Cut

Beef Ribs Seasoned ................\$4.99/lb

Boneless • Ready to Grill

Beef Chuck Steaks.....\$5.49/lb

Beef Flat Iron Steaks......\$5.99/lb

Beef Top Sirloin Steaks......\$5.99/lb

Boneless Center Cuts

Beef New York Steaks ......\$7.99/lb

Boneless Strip Loin

Beef Rib-Eye Steak ......\$7.99/lb

Beef Brisket ......\$3.99/lb

Beef Cross Rib.....\$4.39/lb

Boneless

Beef Chuck Roast.....\$4.99/lb

**100% Beef Chorizo ......\$3.99/lb** *Homemade • Lean* 

## The Harvest Is In! Hatch New Mexico Green Chiles



Fresh Roasted Green Chiles
Roasted on Site

Roasted Full Sacks \$35 Roasted Half Sacks \$18

**Unroasted Sacks \$33** 

Heat Available:
Medium, Hot & Extra
Hot

These Green Chiles are from the Famous Farms of the New Mexico Hatch Valley.

## **NEW LOW PRICES THROUGHOUT THE STORE!**

## Shop at Home: Buckboard City Restaurant & Saloon

n April 2020, COVID-19 brought much of Arizona's economy to a screeching halt. All businesses not deemed "essential" were ordered closed by Arizona's governor Doug Ducey.

The lockdown continued for nearly two months. When Gov. Ducey finally gave

the go ahead to reopen, businesses slowly began the road to recovery. Even those listed as "essential" had a challenge with this economic recovery.

Many small businesses and non-profits in Arizona didn't survive the lockdown. The businesses that did survive are

hanging on as best they can. Copper Area News wanted to give something back to the local business community as a thank you for supporting us through these troubled times. Our newspapers (Copper Basin News, Superior Sun and San Manuel Miner) have been featuring local businesses and non-profits since

the beginning of 2021, encouraging our readers to Shop at Home, stay local and support our local businesses. To date, *Copper Area News* has featured 87 businesses in the Copper Corridor. Local restaurants faced some of the toughest challenges when the pandemic

Continued on page 7



John Tameron is the owner of Buckboard City Restaurant and Saloon.





The Tamerons have maintained the quirky roadside attraction of the "World's Smallest Museum" and their menagerie of recycled objects fountains that were originally constructed by the restaurant's original owners.

Mila Besich | Sun

## Not just a theory: Block play builds STEM skills in early childhood

Young Albert Einstein spent a lot of time playing with blocks. It sparked his imagination and helped develop his scientific mind.

Now, more than a century after his revolutionary theories of relativity were published, there's growing evidence that playing with blocks helps young kids develop the skills needed for careers in science, technology, engineering and math (STEM).

You could buy Einstein's very own blocks, (price: \$180,000 plus \$3 shipping), but any ordinary set will do. Either way, your child will get the same developmental benefits.

How do blocks build STEM skills in early childhood? There's no guarantee your little one will grow up to be a world-famous physicist, but it's not just a theory that playing with building blocks helps kids learn about things like shape, size, location, distance and direction.

Young children learn about these concepts — known as spatial awareness — through movement, exploration and play.

Block play is especially good for spatial learning because it provides opportunities for kids to move and arrange objects and see what happens. Each tower that rises and falls is an experiment in how things in the physical world relate to each other.

But it may be the language shared between children and their adult caregivers during block play that's the key. Researchers are finding that understanding spatial vocabulary — words like "above," "below," "next to," "inside," "over" and "through" — could be what fuels kid's abilities and interest in math and science later on in school. And studies show that children learn to use more spatial language when playing with blocks than when not.

Does early math matter?



Some recent studies show that spatial learning developed in block play relates to math learning as early as age 3. Could that really matter in the long run? Statistically, yes, because students who start kindergarten with stronger math skills go on to do better in elementary school math. And kids who do better in elementary school math are much more likely to graduate from high school and attend college.

What does all this mean for parents?

While the evidence about spatial skills and early math learning is powerful, keep in mind how young kids learn best — through play.

Yes, it's a great idea to get out the blocks and play with your little one, but don't be concerned with trying to teach. Make it fun. Talk together. Follow your child's imagination.

As Einstein said, "Imagination is more important than knowledge."



The LTCOP is on a mission to advocate on your behalf and optimize your access to the care you deserve. The program grew out of our effort to respond to reports concerning our most vulnerable citizens - long-term care residents.

Our advocacy is free of charge, our payment is reassurance knowing you're receiving the best care possible.



Contact us at 602-542-6454



El programa de Ombudsman del Cuidado a Largo Plazo está disponible para los residentes de hogares de ancianos, centros de vida asistida, y hogares de cuidado de crianza para adultos.

El LTCOP (por sus siglas en inglés) tiene la misión de abogar en su nombre y optimizar su acceso a la atención que usted merece. El programa surgió de nuestro esfuerzo por responder a informes sobre nuestros ciudadanos más vulnerables - residentes de cuidado a largo plazo. Nuestra defensa es gratuita, nuestro pago es con consuelo sabiendo que usted está recibiendo el mejor cuidado posible.



Llama Ahora Al 602-542-6454



## Hundreds expected to travel along Arizona Trail from Mexico to Utah in one day

Eight hundred miles is a long distance to attempt to drive in a day. If traveling by foot, bike, horse or any other selfpowered means, it's impossible within 24 hours.

Or is it?

On Saturday, Oct. 9, hundreds of outdoor enthusiasts from across Arizona stage themselves along the Arizona National Scenic Trail (AZT), from the Mexico border to the Utah border, ready to complete the entire trail in a single day. Each person will have a few miles to complete and 24 hours to do it.

#### A Sizable Challenge

"This is no small feat," said Karrie Kressler, coordinator for the challenge. "We're going to need hundreds of committed folks out there to pull this off."

In the previous three years of AZT in a Day, over a thousand hikers, runners, bikers and equestrians have come very close to covering the whole trail in one day, amassing over 5,000 trail miles each year and in their best year completing 97.5% of the trail in a one day.

The Arizona Trail has always been about group effort, and this challenge is no different. "It took tens of thousands of volunteers over three decades to build the Arizona Trail, and now we're delighted to be able to invite everyone to share this amazing public resource during one of the best times of the year," said Matt Nelson, Executive Director of the Arizona Trail Association. "No matter how far you can hike, run or ride, we hope everyone can enjoy some time on the AZT with the ATA this October."

#### **Choosing Your Section**

The 800-mile trail has been divided into sections ranging in length from 1.8 to 18 miles. Participants will have 24 hours to complete their portion of the trail. Online registration is free and open to everyone.

The Arizona Trail offers the public a unique way to experience some of the most scenic and wild parts of Arizona. Participants can choose between desert, mountain, canyon, forest or urban segments of the trail. The AZT passes through eight wilderness areas, four National Forests, two National Parks, one National Memorial, one State Park, and passes through or near 32 gateway communities.

"We advise participants be well-prepared. Some access points require 4-wheel drive or high clearance vehicles," said Karrie Kressler, Administrative Director.

A few sections of the trail are remote and require extra planning. For these sections, participants familiar with backpacking will be required to camp in particular areas at least a day before the actual event to be ready to complete their portion on October 9, according to Kressler.

#### **Fundraising Opportunities**

Participants who want to help raise money to support the Arizona Trail Association can appeal to family, friends and others to pledge dollars to support their commitment on October 9.

"Last year AZT in a Day participants raised over \$50,000

for the trail, an incredible show of support that we are hoping to reach again this year," said Nelson. "It takes a strong organization to protect and maintain 800 miles of trail. As we attempt to raise the funds necessary to sustain the ATA, please think about what your experiences on the AZT are worth."

#### **How to Get Involved**

To sign up, or for more information about AZT in a Day, visit aztrail.org/events/aztinaday-2021/, email karrie@ aztrail.org, or call (520) 261-8460.

#### **About the Arizona Trail Association**

The organization was incorporated in 1994 with the mission to protect, maintain, enhance, promote and sustain the 800-mile non-motorized Arizona National Scenic Trail as a unique encounter with the land. For more information, visit aztrail.org.



A sign on the Arizona Trail.





## Are you at risk for stroke or cardiovascular disease?

Screenings are easy, painless and non-invasive.

Call Life Line Screening at 855-575-6793

Special Offer for Readers **5** screening package for **\$149** 

## Pinal County Supervisor Cavanaugh awards non-profit grants; prioritizes funding for those offering food, shelter, social services

Each year the Pinal County Board of Supervisors sets aside \$100,000 for each district to grant to local nonprofit organizations for the benefit of Pinal County residents. The County staff reviews the grant applications and scores them based on a rubric, rating each organization with a score of 1 to 5 in several different categories.

This year District 1 Supervisor Kevin Cavanaugh awarded \$8,000 (8%) towards education projects, \$20,000 (20%)

towards Economic Development projects, and \$39,500 (39.5%) towards projects relating to food, shelter, and social services. Supervisor Cavanaugh reserved approximately one-third of the funds for requests anticipated during the balance of the fiscal year.

The organizations receiving funds in District One

• Boyce Thompson Arboretum

#### Copper Corridor Economic Development Coalition

- Local First Arizona
- Winkelman Resource Management Center
- Hope Women's Center
- Pinal Hispanic Council
- Hope International Food Pantry
- · Horizon Health
- Salvation Army
- HOHP

## **BUCKBOARD CITY**

hit; they were forced to reduce their services to take out only and limit their capacity when they were finally allowed to re-open.

The old western motif building on Highway 60 is the home to the Buckboard City Restaurant and Saloon. owned by John and Barahthi Tameron. Their family has maintained the quirky roadside attraction of the "World's Smallest Museum" and their menagerie of recycled objects fountains that were originally constructed by the restaurant's original owners.

The menu features a variety of American food favorites including hearty breakfasts to start your day, such as plate size pancakes, filling omelets and of course your basic eggs, bacon and toast breakfast. Lunch offers additional variety with some Mexican food choices but they are well known for their homemade Chicken Tortilla Soup, burgers and sandwiches.

Like all businesses, COVID created significant challenges to operations and in some ways, the pandemic created new opportunities. During the pandemic, the Tamerons developed an outdoor patio that would allow them to expand their saloon premises and create more space for outdoor seating. Prior to the pandemic there was limited room inside the Saloon and those wishing to dine outside had limited space on the wooden patio.

The Buckboard City definitely provides satisfying meals for locals and visitors a like. If you have never taken the time to visit the World's Smallest Museum, it is a must stop visit for everyone.

Buckboard City is located at 1107 W. Hwy. 60. They are open Wednesday through Sunday 7 a.m. to 2 p.m. They are closed on Monday and Tuesdays. Call ahead to reserve group seating or order take out at 520-689-

## **SUPERIOR POLICE REPORT**

Continued from page 2

endangerment and reckless driving. He was transported and booked into Pinal County Jail in Florence.

Found child was reported in the Magma Ave. and Heiner Dr. area.

#### July 16

Theft was reported in the 400 block of Silver St. Robert Carrillo was arrested in the 600 block of Valentine St. on a Pinal County warrant; he was also charged with driving on a suspended license. He was transported and booked into Pinal County Jail. July 17

Jess A Jimenez, 64, Superior, was arrested and charged on a Pinal County warrant. He was transported and booked into Pinal County Jail.

Calls not listed July 4-10 include: field interview (4), suspicious activity (2), agency assist (3), traffic stop (24), alarm (5), citizen assist (1), medical assist (1), animal problem (3), trespassing (1), noise disturbance (1), domestic (1), fire alarm (1), utility problem (2), suspicious person (1), suspicious vehicle (1), suspicious activity (1), reckless driving (2), welfare check (3), code violation (3), mental health (1), victim's rights notification (1) and disorderly conduct (2).

Calls not listed July 11-17 include: agency assist (4),

traffic (5), alarm (1), citizen assist (5), animal problem (5), unwanted person (1), trespassing (1), domestic (1), suspicious person (1), harassment (1), welfare check (4), attempt to locate (1), information (6), found property (1), missing person (2), fraud (2) and disorderly conduct (2). *To reach the Superior Police and Fire Departments:* 

- Emergency (Police Fire Medical) 911
- Police Non-Emergency 520-866-5111
- Police Department Business 520-689-5255

#### Site Coordinator, Ft. Thomas USD

Gaining Early Awareness and Readiness for Undergraduate Programs (GEAR UP)

#### **Position Open Eastern Arizona College**

Eastern Arizona College has a full-time GEAR UP Site Coordinator, Ft. Thomas USD position open based in the beautiful rural area of Graham County, AZ. Excellent salary and benefits offered. The Position Open Notice, which includes application instructions and other important information, and application form, may be viewed and printed http://www.eac.edu/Working at EAC/list.asp call (928) 428-8915 to have a notice mailed or faxed. Position closes at 5:00 p.m. Thursday, August 5, 2021. EOE

## SHOP LOCAL. BUY LOCAL. SUPPORT LOCAL.

#### **Public Notice**

Community Development Block Grant Program

Community Development Block Grant Program
Public Hearing Notice
Pinal County Public Hearing on the Consolidated Annual Performance and
Evaluation Report

The U.S. Department of Housing and Urban Development (HUD) requires Pinal
County to publish information on the performance of projects identified in the five-year
consolidated plan and annual action plans through a Consolidated Annual Performance
and Evaluation Report (CAPER). Projects are funded in whole or in part by Community
Development Block Grant (CDBG) and Home Investment Partnership (HOME). All Pinal
County etitizen are invited to vise their comments recarding the CAPER public input is Development Block Grant (CDBG) and Home Investment Partnership (HOME). All Pinal County citizens are invited to voice their comments regarding the CAPER. Public input is an essential component of this planning effort. The Pinal County Board of Supervisors, in conjunction with the cities and towns of Eloy, Florence, Mammoth and Maricopa would like to invite all members of the public to a public hearing on September 1, 2021 at 9:30 a.m. The public hearing is to review and approve the CAPER. For the complete CAPER, ask questions, or provide comments please contact Connie Alvarado at (520) 866-6266 or Consuelo.Alvarado@pinal.gov. Comments will be accepted from July 29, 2021 to September 1, 2021. The proposed CAPER may be viewed at http://www.pinal.gov/Grants/Pages/CDBG asnx.

DATE	LOCATION	TIME
Wednesday, September 1, 2021	Board of Supervisors Hearing Room Administrative Complex 135 North Pinal Street Florence, AZ 85132	9:30 am

(ADA), the Pinal County Board of Supervisors and Pinal County Board of Directors do not discriminate against qualified individuals with disabilities admission to public meetings. If you need accommodation for a meeting, please contact the Clerk of the Board Office at (520) 866-6068, at least (3) three business days prior to the meeting (not including weekends or holidays) so that your request may be accommodated. Leo Lew County Manager, Certifying Officer

Programa de Subvenciones en Bloque para el Desarrollo Comunitario

Aviso de Audiencia Pública

Aviso de Audiencia Pública

Audiencia pública del Condado de Pinal sobre el (CAPER) Informe Anual

Consolidado de Desempeño y Evaluación

El Departamento de Vivienda y Desarrollo Urbano de los Estados Unidos (HUD)

requiere que el Condado de Pinal publique información sobre el desempeño de los

proyectos identificados en el plan consolidado de cinco años y el plan de acción anual a través de un Informe de Evaluación y Desempeño Anual Consolidado (CAPER). Los proyectos son financiados en su totalidad o en parte por la Subvención en Bloque para proyectos son financiados en su totalidad o en parte por la Subvención en Bloque para el Desarrollo Comunitario (CDBG) y la Asociación de Inversión en Vivienda (HOME). Se invita a todos los ciudadanos del Condado de Pinal a expresar sus comentarios sobre el CAPER. La opinión pública es un componente esencial de este esfuerzo de planificación. La Junta de Supervisores del Condado de Pinal, junto con las ciudades y pueblos de Eloy, Florence, Mammoth y Maricopa, desean invitar a todos los miembros del público a una audiencia pública el 1º de septiembre de 2021 a las 9:30 a.m. La audiencia pública es para revisar y aprobar el CAPER. Para obtener el CAPER completo, hacer preguntas o proporcionar comentarios, comuníquese con Consuelo Alvarado al (520) 866-6266 o Consuelo. Alvarado@pinal.gov. Se aceptarán comentarios desde el 29 de julio de 2021 hasta el 1 de septiembre de 2021. El CAPER propuesto se puede ver en http://www.pinal.gov/Crants/Pages/CDBG.aspx. puede ver en http://www.pinal.gov/Grants/Pages/CDBG.aspx

FECHA	UBICACIÓN	HORA
Miércoles 1° de Septiembre 2021	Sala de audiencias de la Junta de Supervisores Complejo Administrativo 135 Norte Calle Pinal Florence, Arizona 85132	9:30 am

De acuerdo con el requisito del Título II de la Ley de Estadounidenses con Discapacidades (ADA), la Junta de Supervisores del Condado de Pinal y la Junta de Directores del Condado de Pinal no discriminan a las personas calificadas con discapacidades para la admisión a reuniones públicas. Si necesita alojamiento para una reunión, comuníquese con la Secretaria de la Oficina de la Junta al (520) 866-6068, al menos (3) tres días laborales antes de la reunión (sin incluir fines de riados) para que su solicitud pueda ser atendida. Leo Lew Administrador del Condado

MINER, CBN, SUN Legal 7/28/21

## Have a service man or woman you'd like us to recognize? We are proud to support our military and will publish the information at no charge. Email information to editor@minersunbasin.com

### **Public Notice**

NOTICE OF PUBLIC HEARING: A public hearing will be held by the Pinal County Planning and Zoning Commission at 9:00 A.M. on the 19th day August, 2021 in the Pinal County Historic Courthouse Board of Supervisors Chambers, 135 N. Pinal St., Florence, Arizona to consider PZ-C-002-21: a Zoning Ordinance Text Amendment to Title 2 of the Pinal County Development Services Code, adding a new Chapter 2.365: LARGE MASTER PLAN COMMUNITY (I-MPC) ZONING DISTRICT as follows: Chapter 2.365 LARGE MASTER PLAN COMMUNITY (I-MPC) ZONING DISTRICT Sections: 2.365.010 Legislative intent and purpose. 2.365.010 Legislative intent and purpose. 2.365.020 Applicable existing zoning districts and relationship to comprehensive plan. 2.365.030 Minimum comprehensive plan. 2.365.030 Minimum nand/development requirements. 2.365.040 Application requirements. 2.365.050 Large Master Plan Community 2.365.060 Plats and specific site plans. 2.365.070 Amendments. 2.365.080 Authorization. 2.365.090 Validity. 2.365.010 Legislative intent and purpose. A. The L-MPC zoning district is a floating zoning district that encourages creative land development. The intent and purpose of this zoning district is to provide an alternative to conventional and purpose of this zoning district is to provide an alternative to conventional zoning districts by promoting innovative land use planning consistent with the goals, objectives and policies of the Comprehensive Plan and to this title by promoting flexibility for large master planned developments that possess the following characteristics: 1. Predominately residential land uses with following characteristics: 1. Predominately residential land uses with supporting non-residential uses. 2. Property to be comprised of no less than 2,000 gross acres; 3. Provide uses such as commercial, employment and public facilities and services that complement the residential component; and 4. Exemplary design and placement of land uses with proper transitions between dissimilar uses, and adequate open space and other appropriate recreational amenities. B. The L-MPC zoning district is intended to accomplish the following: 1. Permit and encourage innovative large-scale land development while maintaining appropriate limitations on the character appropriate limitations on the character and intensity of use and assuring compatibility with adjoining and proximate properties; 2. Permit greater flexibility within a development to best utilize the features of a particular site, in exchange for greater public benefits that otherwise could not be achieved through standard development processes provided under development processes provided under this title; 3. Ensure that large master planned developments function as integrated communities, with exemplary community amenities and benefits and with enhanced design elements such as, but not limited to: community entry features, social clubs, community spaces, and large recreational facilities; 4. Encourage integrated and unified design and function of the various uses allowed in the accompanying master plan; 5. Encourage a more productive use of land consistent with the public objectives and consistent with the public objectives and standards of accessibility, safety, infrastructure and land use compatibility and 6. Foster a strong sense of community based on the distinctive character of the development and a shared physical environment. 2.365.020 Applicable existing zoning districts and relationship to Comprehensive Plan. A. An application to rezone to an L-MPC zoning district may be submitted for properties within any Zoning District or or properties within any Zonling District of combination of Zoning Districts. Approval of a Master Plan is required prior to development in an L-MPC zoning district. An approved Master Plan establishes the location and character of the uses and the unified overall development of individual

#### **Public Notice**

development areas and phases within the zoning district. The Master Plan shall be adopted by the County together with an approved development agreement approved development agreement between the County and the applicant/ master developer. B. Projects developed under an L-MPC zoning district are only appropriate for, and deemed to be in conformance with, areas designated in the County's Comprehensive Plan land use plan map as either: 1. Residential land use designations (including allowable comprehensive and employment). allowable commercial and employment uses within these designations); or 2. Residential land uses combined with general commercial, employment, activity center or general public facilities and center of general public facilities and services land uses in any combination. At the time of the approval by the County of the L-MPC zoning district, the land shall be designated on the County's Comprehensive Plan land use plan map consistent with the land use designations that best aligns with the most common zoning district identified within the approved Master Plan. 2.365.030

Minimum Iand/development Industrial Master Plan. 1.265.030 Minimum land/development requirements. The minimum land/ development requirements for an L-MPC zoning district are: A. The land has a minimum of 2,000 contiguous acres under the ownership or exclusive control of a single legal entity who shall be the of a single legal entity who shall be the applicant/master developer for the entire project; B. The land has direct access to an arterial or higher roadway classification and is located within one (1) mile of a proposed or existing high capacity roadway interchange or higher roadway classification C. The development includes planned multimodal transportation systems; and D. The includes planned multimodal transportation systems; and D. The development includes coordinated single family and multi-family residential that is supported by commercial, employment and public facility uses intended to complement the residential component. 2.365.040 Application requirements. An application for an L-MPC zoning district shall comply with the rezoning process and requirements set forth in Chapter 2.166 PCDSC. An L-MPC zoning district application shall not be accepted for processing on any property that was part of a PAD overlay or change in zoning district application denied by the supervisors within the previous six months. 2.365.050 Development Master family and multi-family residential that is months. 2.365.050 Development Master Plan. Approval of a Master Plan (MP) is required prior to development in an L-MPC zoning district. The purpose of the L-MPC is to establish the location and L-MPC is to establish the location and character of planned uses and a unified development pattern with regards to balance and application, and phasing of amenities and supporting infrastructure. The L-MPC shall include, at a minimum: A. Title page that states: 1. Project came. 2. Case number (to be added at the time of filing). 3. Date of filing. 4. Revision dates (with any resubmittals). B. Principals and Development Team Page. This page will provide the name, address, telephone number and email address for the applicant/master developer and any the applicant/master developer and any members of the development team including, but not limited to, all architects, landscape architects, civil engineers, traffic engineers, legal representation and other professionals. C. Table of Contents page. D. Site Conditions and Location. This section shall provide information regarding the current condition of the project site, including: 1. Acreage; 2. Current land use and description of any structures and/or buildings; 3. Parcel map; 4. Ownership information for subject property; 5. An ALTA survey prepared no more than 60 days prior to the applicant/master developer and any subject property, 5. All ALIA survey prepared no more than 60 days prior to the date of filing; 6. Ownership and use information for surrounding properties within one mile; 7. Surrounding zoning

#### **Public Notice**

an arterial or higher roadway classification and proximity to proposed or existing high capacity roadway interchange or higher capacity roadway interchange or higher roadway classification. E. Comprehensive Plan Conformance. This section shall describe how the proposal is in conformance with the County's Comprehensive Plan. F. Development Plan. This section will provide a Development Plan prepared by a design professional for the entire project site identifying, at minimum, the following: 1. Roadway network and classifications thereof, for all collector and higher roadway classifications: 2. Development thereof, for all collector and higher roadway classifications; 2. Development areas; 3. Drainage, washes or other natural features, either manmade or natural; 4. Major open space areas including public safety facilities and public services and utilities; and 5. Trails network plan. G. Project Development Table. This section will provide the following: 1. Area of each development area; 2. Land uses for each development area; 3. Residential density of each development area; 4. Total possible dwelling unit count (if applicable) for each residential development area; 5. Total square footage of non-residential land uses for each development area; and 6. square rootage or non-residential and uses for each development area; and 6. Minimum area of open space for each development area. H. L-MPC Use Districts. This section shall provide the use, density and intensity classifications use, density and intensity classifications that will apply to each development area. Development areas may have more than one possible use, density or intensity classification. The L-MPC Use Districts shall utilize, to the greatest extent possible, existing Pinal County Zoning Classifications. If a development type cannot be achieved within any existing zoning classification an applicant may cannot be achieved within any existing zoning classification, an applicant may propose a custom use classification for consideration as provided herein. If custom use classifications are proposed, each shall include, at minimum, the following standards: 1. Density (if residential) or intensity and total square footage of use (if non-residential): 2. Minimum Lot Area 3. Minimum Lot Width Minimum Lot Area 3. Minimum Lot Width 4. Lot coverage; 5. Building setbacks or build-to lines; 6. Maximum height; 7. Landscape setbacks; and 8. Permitted land uses. 9. Exhibits detailing specific dwelling/building group types and arrangements to the satisfaction of planning staff. Each custom use classification shall be identified by a specific name to avoid confusion with standard zoning classifications. I. Master Project Design Character and Theming. This section shall provide the overall project design and character themes, concepts and/or other illustrative guidance. These character and theming concepts shall include, at a minimum: 1. guidance. These character and theming concepts shall include, at a minimum: 1. Overall project landscaping theme. 2. Overall project landscaping theme. 2. Overall project architectural character theme, including entry monuments and streetscape elements. 4. Areas with activity centers. Themes shall include visual examples of theme concepts. Concepts shall include specific materials, colors and/or vegetation options. Specific designs shall be required at the time of platting and/or specific site plan processing (PCDSC 2.365.060). J. Zoning Implementation Table. This section shall provide the total number of residential dwellings as well as the total amount of square footage of non-residential land uses allowed within each development area and overall L-MPC development area and overall L-MPC area. As each development area, or portion thereof, is platted or site planned, the applicant/master developer shall provide an updated zoning implementation table that (1) identifies the

#### **Public Notice**

identifies the dwelling units and/or square footages assigned to the specific development area or portions thereof; and (3) updates the total remaining square footages and/or dwelling units for square footages and/or dwelling units for the remaining project-wide unassigned development area. The zoning implementation table on the last processed approval is the controlling table and all prior tables are void. Any remaining square footages and/or dwelling units remaining after full buildout of the project area shall be forfeited and are deeped no longer available. and are deemed no longer available. K. Signage Standards. This section may either (1) refer to the typical standards of this title, or (2) provide specific standards for the entire project area or specific development areas. L. Infrastructure. development areas. L. Infrastructure. This section will provide a basic analysis for the project's circulation system, grading and drainage system for the overall site and how water and wastewater will be provided including utility and public safety facilities that can be used to enhance the provision of services to the region surrounding the development site. enhance the provision or services to the region surrounding the development site. M. Phasing Plan. This section shall provide a phasing plan for the overall project which includes infrastructure. N. Additional Information. Nothing herein shall be construed as limiting what may be included in an L-MPC. The County may require and/or the applicant/master developer may include additional developer may include additional information, development standards or other materials within the final application including, but not limited to, traffic studies and archeological reports. Failure to submit the requested additional information, standards or materials will constitute an incomplete application and will not be processed. O. A regional transportation planning study as determined by the County Engineer. transportation planning study as determined by the County Engineer.

2.365.060 Plats and specific site plans. Plats and/or specific site plans or individual site plans in substantial compliance with the approved master plan shall be filed in accordance with Chapter 2.200 PCDSC, the schedule for development, if any, or the County's subdivision regulations. Prior to development area or areas in order to (1) complete the required zoning implementation table as per PCDSC 2.365.050(J) and to (2) finalize design requirements as per subsection (F) of this section. A. There may be more than one plat and/or specific site plan or individual site plan within the L-MPC zoning district.

B. Approval of a specific site plan in accordance with Chapter 2.200 PCDSC does not replace the plat process and shall not be used to circumvent the plat process. shall not be used to circumvent the plat process required by the County's Subdivision Regulations. C. Where the Subdivision Regulations. C. Whiter time plat process is required, no site plan, if required, may be approved prior to final plat approval. D. A plat, specific site plan or individual site plan shall be deemed in substantial compliance with the master plan and development agreement; provided, that the plat, specific site plan or individual site plan does not: 1. Change the uses or character of the approved L-MPC, development plan or development areas. 2. Increase the approved maximum density or intensity of the L-MPC or subject development area. 3. L-MPC or subject development area. 3. Change the number or make a substantial change in the location of streets with an arterial or higher classification. 4. Contain changes which would normally cause the plat or site plan to be disqualified under the applicable criteria. E. Dedications may be required with approval of the final plat or specific site plan or individual site class when substantiated by final chudics plan when substantiated by final studies

#### **Public Notice**

final plat, specific site plan or individual site plan by County staff. Studies may be for, but are not limited to, water and tot, but are not liftlied to, water and wastewater, drainage, hydrology, and traffic analysis. F. At the time of tentative subdivision plat application for any development areas (or any part thereof), the applicant/master developer shall ine applicationaster developer strains provide development area specific detailed architectural, lighting and landscaping guidelines that comply with the overall master character and theming provided in PCDSC 2.365.050(I). The Community Development Director (or decignos) shall conduct a decign review. Community Development Director (or designee) shall conduct a design review of any submitted plans to verify compliance with approved specific guidelines prior to issuance of any building permits. G. If a plat, or site plan does not substantially conform to the approved master plan, the Community Pevelopment Department or Public Development Department or Public Works Department shall notify the applicant/master developer of the deficiency, and County staff review shall be suspended until the deficiency is remedied. H. Minor land divisions are remedied. H. Minor land divisions are prohibited within the boundaries of an approved L-MPC zoning district. All land divisions shall be processed as a subdivision according to PCDSC Title 3. Modifications and appeals of the subdivision provisions under Chapter 3.60 PCDSC may only be used to modify the provisions of Chapters 3.20 and 3.50 PCDSC. 2.365.070 Amendments to the Master Plan. A. Major Amendment. An amendment will be deemed major if it involves any of the following as determined by the Community Development Director: 1. A request for different type of land use not included in the L-MPC; 2. A greater than 10 percent change in development area boundaries the L-MPC, 2. A gleater trail to percent change in development area boundaries when located within 600 feet of the exterior boundaries of the L-MPC zoning district; 3. A request to waive, or a change altering, any condition or stipulation of approval; 4. Changes in locations or classifications of streets identified as a classifications of streets identified as a collector or higher roadway classification; 5. Changes in locations or use of open space areas, excluding minor shifts in size, location and/or uses that are consistent with the approved L-MPC; 6. Dwelling unit density transfers or non-residential intensity transfers between development areas which are greater than 10 percent of the total density or intensity of the taking or receiving development areas; 7. An increase in the overall project density or non-residential development areas; 7. An increase in the overall project density or non-residential intensity; 8. A change in location of wastewater facilities or change in the wastewater system excluding collection lines; 9. A deletion or addition of acreage to an approved L-MPC boundary; 10. A severance of a portion of the L-MPC zoning district; 11. Abandonment of an existing approved L-MPC by approval of a new L-MPC over the entire property; 12. Any change in the development phasing schedule that results in the delay of infrastructure improvements affecting properties beyond the approved L-MPC boundary; 13. Any significant change to the content of the master plan after a final master plan has been approved; 14. A master plan has been approved; 14. A change that would have a significant change that would have a significant impact on surrounding properties; 15. Changes in signage standards for the entire project area, if the proposed change is not in compliance with the standards set forth in this title, as amended; or 16. Any change to the approved development agreement that would have a substantial effect on the master plan or stipulations of approval. B. Major L-MPC Amendment Procedure. Requests for major amendments shall follow the same procedure as the initial

#### **Public Notice**

application for approval of an L-MPC. C. Minor L-MPC Amendments. Any request that is not major, as defined in subsection A of this section, or is otherwise determined by the Community Development Director to be a minor amendment. In general, minor L-MPC amendments are small adjustments to the content of the L-MPC that do not substantively or materially alter the substantively or materially after the original character and/or intent of the L-MPC. D. Milor L-MPC Amendment Procedure. 1. Requests for minor L-MPC amendments shall be filed with the Community. Development Department and exhibits to the applicable for as Community Development Department and subject to the applicable fee as specified in the County's fee schedule adopted from time to time. 2. The request will be routed for comment to any affected County departments. 3. Upon receipt of comments, but no later than 10 working days, the Community Development Director will determine whether to approve depart or request remisiens to the Director will determine whether to approve, deny or request revisions to the requested amendment. 4. Applicant/master developer will be notified by letter of the Community Development Director's decision and a copy of the letter will be filed for public record. E. Density/Intensity Transfers. The Community Development Director may permit residential unit density and/or nonresidential intensity transfers of 10 percent or less between development areas within the L-MPC. development areas within the L-MPC, provided: 1. The procedures for such transfers are explicitly stated within the L-MPC and will be allowed only once per residential development area; 2. Density reaster proposals indicating donor and recipient areas are submitted to the Community Development Director for Community Development Director for administrative review and approval; and 3. The overall density of the L-MPC is not exceeded. F. Reduction or Removal. An approved L-MPC zoning district may not be rezoned unless the remaining portion of the approved L-MPC can stand alone without changing the character, circulation or onen space as originally approved as without changing the character, circulation or open space as originally approved as determined by the Community Development Director. G. Variances. The Board of Adjustment shall not grant any variances for an approved L-MPC. H. Appeals. Appeals of actions and/or decisions of the Community Development Director shall be made to the Board of Adjustment and processed nusurant to Director shall be made to the Board of Adjustment and processed pursuant to Chapter 2.155 PCDSC. 2.365.080 Authorization. The various County officers and employees are hereby authorized and directed to perform all acts necessary and desirable to give effect to this chapter. 2.365.090 Validity. Should any provision of this chapter be deemed or held to be invalid or unconstitutional by the decision of any court of competent jurisdiction, such decision shall not affect the validity of the remaining portions thereof. COPIES OF THE PROPOSED TEXT AMENDMENT ARE AVAILABLE FOR REVIEW ON THE PINAL COUNTY WEBSITE AT https:// PINAL COUNTY WEBSITE AT https://
w ww.p.inalcountyaez.gov/
CommunityDevelopment/Planning/
Pages/OrdinanceMajorCPA.aspx
UNDER ZONING ORDINANCE
AMENDMENTS. ALL PERSONS
INTERESTED IN THE HEARING AT THE
TIME AND PLACE DESIGNATED
ABOVE AND STATE THEIR APPROVAE

ABOVE AND STATE THEIR APPROVAED

ABOVE CITIONS TO ANY PROPOSED ABOVE AND STATE THEIR APPROVAL OR OBJECTIONS TO ANY PROPOSED AMENDMENT. Contact for this matter: Steve Abraham E-MAIL ADDRESS: steve. abraham@pinalcountyaz.gov Phone #: (520) 866-6045 Fax: (520) 866-6435 DATED THIS 22nd DAY OF JULY, 2021. Pinal County Planning and Development Department /s/ Lester Chow, Community Development Director MINER, CBN, SUN Legal 7/28/21

## COPPER CORRIDOR COMMUNITY CALENDAR

#### **Back to School Checklist**

Make sure you have your birth certificate on hand as well as your up to date immunization records for each school age child. Need immunizations? Make an appointment to visit Gila County Public Health Department, located at 5515 S. Apache Ave., Globe, by calling 928-402-8811. You may also call for more information. Gila County will provide services for Ray students, too.

### **Dudleyville Burn Ban**

Effective May 1 - Sept. 30 a BURN BAN is in effect for the Dudleyville Volunteer Fire District which includes the area of Dudleyville, Indian Hills and Aravaipa. Burn permits for both residential and agricultural purposes are not valid during this time.

## Family First School Supplies Drive

Support local students by bringing donations to Family First Pregnancy Care Center and Family Diaper Bank, 1575 W. American Ave., Oracle, now through Aug. 5. Cash, check or credit card donations also accepted. Donation receipt is available upon request. For more information, call 520-896-9545.

## Community Input Sought for Superior's General Plan

The Town of Superior is seeking residents' input on the update to the General Plan. This is the plan that will guide the Town's future for the next 10+ years. The General Plan contains visionary goals and policies that will drive decision making for topics including land use, transportation, public facilities, open spaces, housing and other critical community resources. You are invited to participate in an online survey through the month of July. Go online to https://www. surveymonkey.com/r/SuperiorGenPlan. Paper copies are available at town hall. Voice your priorities to the town as it grows and develops. For more information, email Amy Garinger (amy.garinger@ kimley-horn.com) or Arlene Diaz-Gonzalez (adgonzalez@superioraz.gov).

### JFK Kindergarten Registration

John F. Kennedy Elementary (Superior) is accepting Kindergarten Registrations for the 2021-2022 school year. Children must be 5 years of age by Sept. 1, 2021. Parents/Guardians will need to provide the child's original birth certificate, immunization record, and proof of residency. Applications are available at JFK Elementary School, 1500 Panther Drive, Superior. For more information, please call the Kennedy office at 520-689-3000 ext. 3049.

#### **Superior Headstart Registration**

Headstart is a free preschool program in your area located at 150N. Lobb Ave. Our program promotes school readiness and prepares your children for kindergarten. In our program your children will receive meals, learning experiences that promote growth in all areas of child development, and individualized services for all children. Headstart is currently accepting applications for the upcoming school year. If you're interested you can start the application process at www.pgccs.org or you can speak to one of the staff at the site. 520-689-2812 is the number to call for more information.

## JULY

## 3 1 San Manuel Community Meeting

Join us on the last Saturday of every month for the San Manuel Revitalization Coalition community meeting at the San Manuel Community Center, 111 W. 5th Ave.. Bring your friends and neighbors! This month the meeting will be on July 31 from 10 a.m. - noon.

## **AUGUST**

## 2 Enchilada Lunch at the Oracle Community Center

Take out or eat in our \$5 rolled red sauce cheese enchilada lunch at the Oracle Community Center on Monday, Aug. 2, from noon -1 p.m. It comes with rice, beans, dessert and drink, all for a donation of \$5.

## Superior Schools Meet the Teacher Night

Meet the Teacher for J.F. Kennedy Elementary School and Superior Jr/Sr High School will be held Aug. 3, 2021 5-7 p.m. at the schools.

## Free Water Splash Fun Event!

On Friday, Aug. 6, 5-9 p.m. at the Hayden High School football field in Winkelman, there will be waterslides at the Free Water Splash Fun Event. Bring your swimsuits and towels! Bring your own lawn chairs! There will be free hot dogs, water, popsicles and watermelon, too! All are welcome! This event is hosted by HWUSD, Town of Hayden and Town of Winkelman.

## 1 1 Child Find at Mammoth-San Manuel Schools

The Mammoth-San Manuel School District and Arizona Early Intervention (AzEIP) will offer free developmental screenings for children of the community who are under the age of 5. Screenings will take place on Wednesday, Aug. 11, from 9 a.m. to 1:30 p.m. at the Mammoth-San Manuel District Auditorium. Please call Mammoth-San Manuel Pre-K 12 office at 520-385-2336 for more information and to schedule an appointment.

## 14 Community Yard Sale at the Oracle Comm. Center

On Saturday, Aug. 4, 8 a.m. - noon, the Oracle Community Center is holding a community yard sale. There are 15 vendor places still available, but going fast. Cost is \$5 per space of approx. 12 ft. You can rent two if you need more space. Set up your own canopy in the top parking lot. Arrive at 7 a.m. to set up booth wares. No donations of goods to OCC this time around. Profits made at the booth are yours to keep. Please: no food is to be sold! Green, bean or breakfast burros will be sold inside the center for \$4 each. Coffee, water or soda will cost \$1 each. Call 896-9326, or reserve or pay at info@oraclecommunitycenter.

## SPED Records to be Destroyed at Ray Schools

All former Ray School Special Education students: If you participated in the Ray School Special Education program during the 2015/2016 school year, you are being notified that those records will be destroyed after Aug. 18. If you are interested in receiving copies of your records, contact the Special Education office of the Ray School District.

## **18** GED Classes Taught at CAC-Aravaipa

Central Arizona College will have GED classes beginning Aug. 18, 5:30 to 8:30 p.m., Mondays and Wednesdays at Aravaipa Campus. Call the campus at (520) 357-2800 to register.

## **OCTOBER**

## 2 CV Foundation Annual Health Fair

"Get Out and Get Fit!" at the bi-annual health fair brought to you by the CV Foundation, which will be held on Saturday, Oct. 2, from 9 a.m. - 2 p.m. on the hospital campus, 5880 S. Hospital Drive in Globe. The "Get Fit Run" competition heat will begin at 9 a.m. Mark your calendars! There will be health, wellness and safety booths, outdoor activities, food trucks, arts and crafts and so much more! Booth operators are requested to provide their own chairs, tables and canopies if possible. For more information send an email to: contactus@cvrmc.org or mail: Shantae Hunter, 5880 S. Hospital Drive, Globe, AZ 85501.

## **16** Free Shred-A-Thon in Superior

The Superior Chamber of Commerce is partnering with the Pinal County Attorney's office and others to present a free Shred-a-thon in Superior on Saturday, Oct. 16, 9 a.m. - 11 a.m. at the Superior Town Hall, 199 N. Lobb in Superior. A maximum of five 13-gallon trash bags or bankers boxes are allowed per person. As October is Domestic Violence month, a donation is suggested of toiletries to benefit Pinal County Abuse Shelters. Items include: toothpaste, toothbrushes, deodorant, shampoo, soap and feminine products.

Submit information to CBNSUN@minersunbasin.com, online at copperarea.com/pages/forms or call 520-363-5554. Listings are free. Copper Area News reserves the right to edit or refuse submissions. Submissions are due the Friday before Wednesday publication.

## **COPPER CORRIDOR CHURCH DIRECTORY**

#### Casa De Salvacion

201 E. Kino (& Catalina) Mammoth

> Carlos Gonzalez 520-487-2219

Domingo: Escuela Dominical 10-10:45 a.m. Servicio de Alabanza 11 a.m. Lunes: Servicio de Oracion 6:30 p.m. Miercoles: Estudio Biblico 6:30 p.m.

## **First Baptist Church**

103 W. Galiuro, Mammoth

Pastor Joe Ventimiglia 520-405-0510

Sunday School – 9 a.m. Sunday Worship – 10 a.m. Prayer Meeting Wed. – 5:30 p.m. Movie Night Last Friday of the Month – 7 p.m.

"The Church on the Hill"

## Lighthouse Assembly of God

Hwy. 77, MP 134, 1/2 mi S of Winkelman

Pastor David Wade 520-356-6718

Worship Service 9 & 11 a.m.; Evening 6:30 p.m. Wednesday Family Night 7 p.m.

**We Welcome You!** www.YourLighthouseFamily.com

## Oracle Seventh-Day Adventist Church

2150 Hwy 77 Oracle

**Pastor Michael Soto** 

Saturday Sabbath School 9:30 a.m. Saturday Worship Service 11 a.m.

## San Pedro Valley Baptist Church

Dudleyville Road, Dudleyville

Pastor Anthony DaCunha 520-357-7353

Sunday School 9:45 a.m. Morning Worship 11 a.m. Evening Service 6 p.m. Wednesday Prayer Meeting 7 p.m.

## Church of Jesus Christ of Latter-day Saints

Kearny Ward 200 Hammond Dr.

#### Bishop Brian Coleman

Sunday Morning Meetings: Sacrament 10 a.m. Scripture Study 11 a.m.

## **First Baptist Church**

1st & Nichols, San Manuel

Pastor Kevin Duncan 385-4655

Sunday Bible Study 9:45 a.m. Worship 11 a.m. Sunday Evening Discipleship 5 p.m. Sunday Evening Worship 6 p.m. Wednesday Prayer Meeting 6 p.m.

Living Word Chapel

Copper Corridor

Love God, Love People

Pastor James Ruiz

520-896-2771

Join us at 5 p.m.

402 Danbury Rd., Kearny

www.lwcoracle.org

Find us on Facebook @

LWC Kearny

## Advertise Your Church Here!

## Living Word Chapel-Oracle

Casual, Relevant, Contemporary

Pastor James Ruiz 520-896-2771

Join us at 8:45 or 10:30 a.m. 3941 W. Hwy. 77

www.lwcoracle.org Find us on Facebook @ LWC Oracle

3270 E. Armstrong Ln., Tucson

(Behind Golden Goose)

Pastor Karen Kelly

520-344-4417

Saturday Worship 9 a.m.

A House of Prayer, Healing & Salvation

www.pathwayofhope.net

pastorkaren@pathwayofhope.net

Hill St. & Stone Ave., Superior

Pastor Albert M. Rodriguez

480-354-4499 H

480-329-3647 C

Sunday Morning Service 10 a.m.

Wednesday Bible Study 5 p.m.

Victory in Jesus

## Oracle Union Church 705 F. American Ave Pathway of Hope Foursquare Church

705 E. American Ave. Oracle

Pastor Dr. Ed Nelson 520-784-1868

Sunday Service 10 a.m. Wednesday Bible Study 11 a.m. Thursday Prayer Time 11 a.m. to Noon

#### Superior Harvest Church

**Set Free Church** 302 Danbury, Kearny

Pastor Daniel Sostre 480-645-7687

Sunday Service 10 a.m. Followed by Fellowship Luncheon Food Boxes Upon Request 760-238-0474

Sinners Welcome

## Church of Jesus Christ of Latter-day Saints

San Manuel Ward • 101 S. Giffin Ave.

Bishop Jim Bingham 520-385-4866

Sunday Morning Meetings: Sacrament 10 a.m. Scripture Study 11 a.m.

## Church of the Good Shepherd

Bottom of School Hill, Kearny

Pastor Peter Vaught 520-363-7283 www.thegoodshepherd.pbworks.com

Sunday Worship 9 a.m.

UMC in cooperation with the Episcopal Church & the Evangelical Lutheran Church of America We stand in awe of God and of one another

## Infant Jesus of Prague Catholic Church

501 Victoria Circle, Kearny

Rev. Fr. George Kunnel (Pastor) 520-363-7205

Daily Masses Tues. 5:30 p.m.; Thurs. 8:30 a.m. Saturday Vigil 6 p.m.; Sunday Mass 9 a.m. Sunday Religious Ed for Children, Youth Ministry & Jr. High Youth Groups 10:15 a.m.

## Oracle Assembly of God

1145 Robles Rd. Oracle

Pastor Nathan Hogan

Sunday Prayer 10 a.m. Morning Worship 10:30 a.m.

## 103 Hammond Dr., Kearny

Minister George Randall 520-363-7711

Family Life Christian Center 56 Kellner Ave., Superior

"When Life Hurts - Only God Heals"

Pastors Dennis & Sandy VanGorp

520-689-2202

Sunday Prayer 9:45 a.m.

Worship 10:30 a.m.

2nd Sunday Miracle Service 6 p.m.

Wednesday Bible Study 6 p.m.

Everyone is Welcome • Assembly of God

**Kearny Church of Christ** 

Sunday Bible Study 10 a.m. Sunday Worship 11 a.m. Evening Worship 6 p.m. Wednesday Bible Study 7 p.m.

Serving All of the Copper Basin Area

### **Oracle Church of Christ**

2425 El Paseo Oracle

Richard Ferris 520-818-6554

Sunday Bible Study 10 a.m. Sunday Worship 11 a.m.

## Presbyterian Church of Superior

100 Magma Ave., Superior **520-689-2631** 

Worship Service Sunday: 10 a.m. All are welcome.

Anonymous prayer box located at Save Money Market. We will pray for you!

## St. Francis of Assisi Catholic Church

11 Church Ave., Superior

Fr. Samuel Jandeh 520-689-2250

Weekday Mass Tues.-Fri. 8 a.m. Saturday 5 p.m. • Sunday 9 & 11 a.m. Confession: Sat. 4-4:45 p.m. or by req. www.stfrancissuperior.org

## Vista United Methodist Church JOIN US ONLINE Sunday live at 10 a.m. (Or stream anytime)

Sunday live at 10 a.m.
(Or stream anytime)
www.vistaumc.org
Facebook/Vista UMC

Community, Friendship & Faith Fred Baum, Pastor 520-825-1985 To be included in the weekly church listing, please call 520-363-5554 or 520-385-2266. (520) 385-2266 & (520) 363-5554

Buy Online: bit.ly/2kcmZaP

## CLASSIFIED

Deadline Friday 5 pm



## 1. Automobile

DONATE YOUR CAR TO CHARITY. Receive maximum value of write off for your taxes. Running or not! All conditions accepted. Free pickup. Call for details. 866-932-4184 (AzCAN)

WANTED OLD SPORTSCARS/CONVERTIBLES: Porsche, Mercedes, Jaguar, Triumph/MG, Ferrari, Corvette & others! 1973 & OLDER! ANY condition! TOP \$\$ PAID! Call/Text: Mike 520-977-1110. I bring trailer & cash! (AzCAN)



## Got a car or truck to sell?

Get it sold fast.
Use the classified.

Call 520-363-5554 or 520-385-2266 today!

## 10. Business Services

DASCH IN Thrift Shoppe 520.336.8750

375 E. American Ave., Unit 1 Oracle, AZ

#### **PRINTING**

Letterheads \* Envelopes
Business Cards \* Flyers
Business Forms \* Copies
Newsletters \* Programs
Brochures \* Rubber Stamps
Wedding Announcements
Graduation Stationery \* Posters
Door Hangers \* Raffle Tickets
San Manuel Miner
Elks Plaza, San Manuel

(520) 363-5554

CbnSun@MinerSunBasin.com

## 10. Business Services

Peppersauce

**Motorsports** 

TIRE SHOP

136 W. 8th Ave..

San Manuel

Offering

**Passenger** 

Car & Truck

Tire Repair

520-385-4265

15. Furniture

For Sale: Hot Point

Electric Range.

Never been used.

520-363-7510

Couch with two

built-in recliners.

FREE to the

person who

will provide the

muscle to haul

it off. Excellent

condition.

480-620-5401

## ess Services 16. Financial Services

#### LOANS ARRANGED UNLIMITED CAPITAL Business and commercial

loans arranged, UNLIMITED CAPITAL. \$50,000 and up. If turned down by lenders for your commercial projects, try us. Call 520.955.3393. Email: jv21moneybroker@gmail. com, or write: PMB 113, 7090 N Oracle Rd Ste 178, Tucson, AZ 85704.

## 20. Help Wanted

#### GILA COUNTY LIBRARY DISTRICT LIBRARY CLERK

Essential Duties and Responsibilities
• Performs circulation desk tasks
including: charge/discharge of all
materials, book renewals, book reserves
and collection of fines using automated
system; organizes and checks books in
the pre-shelving stage, shelves books,
straightens shelves, move books to
make room on shelves and shelf reading;
monitors internet computers and
maintains usage logs.

- Maintains customer confidentiality in compliance with Arizona State Law; maintains customer information database file on automated system and provides routine reports regarding customer usage and other statistics.
   Assists with routine problems.
- customer service and reference questions; registers new customers for library cards, enters customer data in automated system and provides key information to assist customers in using and feeling comfortable in library environment; assists customers in the use of public computers, online resources and the library automation system; answers or locates information regarding reference questions and assists in book
- Provides community outreach including programming for children, teens and adults; assists in the planning of summer reading programs for children.

selections

 Performs other duties as assigned.
 To apply, go online to gilacountyaz.gov and click on "employment" or apply in person at 1400 E. Ash St., Globe.

## 20. Help Wanted

Find your next job in the classified!

#### PART-TIME DRIVER WANTED

Hayden High School has an opening for a parttime CTE driver for the 2021-22 School year. Applicants must have a clean driving record and is able to safely drive a small mini bus. If you are interested in being a part of a great team of dedicated student transportation professionals, please contact Jeff Gregorich at 520-356-7876, Ext. 1310.

HWUSD is an equal opportunity employer.

## 18. Fitness/Beautv

Life Alert. One press of a button sends help FAST, 24/7! At home and on the go. Mobile Pendant with GPS. FREE First Aid Kit (with subscription.) CALL 833-518-1809 FREE Brochure. (AzCAN)

## 25. Instruction

TRAIN ONLINE TO DO MEDICAL BILLING! Become a Medical Office Professional online at CTI Get Trained, Certified & ready to work in months! Call 866-459-5480. (M-F 8am-6pm ET) (AzCAN)

## 44. Yard Sales

SMSS (520-385-4991) will sell the contents of unit 9C, 7/29/21, at 9:00, in consideration of back rent. Sale subject to cancellation.

Make more \$\$\$\$ Advertise your yard sale here!

45. Misc.

DISH Network. \$64.99 for 190 Channels! Blazing Fast Internet, \$19.99/mo. (where available). Switch & Get a FREE \$100 Visa Gift Card. FREE Voice Remote. FREE HD DVR. FREE Streaming on ALL Devices. Call today! 1-855-722-2290 (AzCAN)

DIRECTV for \$69.99/mo for 12 months with CHOICE Package. Watch your favorite live sports, news & entertainment anywhere. One year of HBO Max FREE. Directv is #1 in Customer Satisfaction (JD Power & Assoc.) Call for more details! (some restrictions apply) Call 1-844-244-7498 (AzCAN)

100. Real Estate

## 45. Misc.

NEED NEW FLOORING? Call Empire Today® to schedule a FREE in-home estimate on Carpeting & Flooring. Call Today! 877-591-3539 (AzCAN)

BATH & SHOWER UPDATES in as little as ONE DAY! Affordable prices - No payments for 18 months! Lifetime warranty & professional installs. Senior & Military Discounts available. Call: 888-709-0796 (AzCAN) 45. Misc.

LONG DISTANCE MOVING: White-Glove Service from America's Top Movers. Fully insured and bonded. Let us take the stress out of your out of state move. FREE QUOTES! Call: 877-706-1204 (AzCAN)

Never Pay For Covered Home Repairs Again! Complete Care Home Warranty COVERS ALL MAJOR SYSTEMS AND APPLIANCES. 30 DAY RISK FREE, \$200.00 OFF 2 FREE Months! 1-877-565-0239 (AzCAN)

### 80. Rentals

## Dalton Realty 520-689-5201

Superior, Kearny & Top of the World Rentals

## MAMMOTH APARTMENTS

WE ARE
CURRENTLY
ACCEPTING
APPLICATIONS
FOR OUR 1 & 3
BEDROOM UNITS.

Please contact Rafael for details 575-300-9825 Or VillayeGlenApts@ymail.com

Section 8 accepted

100. Real Estate

## 80. Rentals

## **Oracle Apartments**

1256 W. Neal St., Oracle, AZ 85623

## "Good things are happening!"

39 modern 1 & 2 bedroom apartments for individuals, families and seniors, families, and disabled. Subsidy depending on availability and eligibility. Certain income restrictions apply. Federally subsidized.

- On-Site Managers Office
- On-Call Maintenance
- Playground/Basketball Hoop
- 30 Minutes from Tucson
- Lease, Security Deposit Required

This institution is an equal opportunity provider and employer.

An equal opportunity employer, committed to ensuring non-discrimination in all terms, conditions and privileges.

For information and application, come in or call (520) 896-2618
T.D.D. (800) 842-4681

Office Hours:
Wednesday-Thursday
HOUSING
9 a.m.-2 p.m.



100. Real Estate

## Amy Whatton Realty



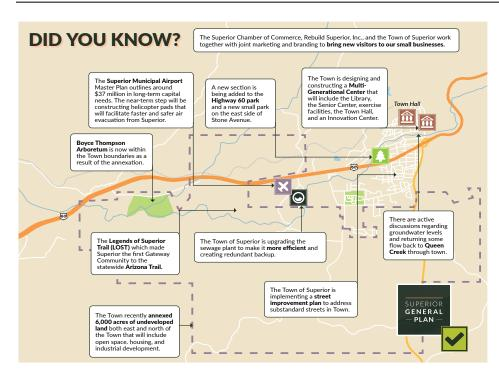
Phone: 928-812-2816
Email: whattona@gmail.com

Helping families find their dream homes since 1986.

#### **SAN MANUEL**

- 917 3rd Ave. 3 bdrm 1 ba home. Remodeled kitchen, newer flooring, block wall in back. Appliances included. Must see! \$127,000
- 201 E. 4th St. 2 Bdrm 1 Ba home on large corner lot. Completely fenced, 2 sheds, upgraded windows, roof and paint. Includes appliances. Must see! \$110,000

Amy Whatton Broker (928) 812-2816





# We need YOUR INPUT on the future direction of Superior!

The Town of Superior is updating the General Plan – the plan that will guide your Town's future for the next 10+ years. The General Plan contains visionary goals and policies that will drive decision making for topics including land use, transportation, public facilities, open space, housing, and other critical community resources.

For the General Plan to truly represent the community's vision for the future, we need your voice in planning for the future of Superior!

## **WHAT:**

Community Survey on the Future of Superior.

## **WHERE:**

https://www.surveymonkey. com/r/SuperiorGenPlan or paper copies will be available for pickup and drop-off at Town Hall.

## WHFN:

July 1st-30th, 2021

## WHY

Voice your priorities for the Town as it grows and develops. Input you provide will be used to identify specific policies and strategies for how and where the Town will grow and invest resources in the future.

Please contact Amy Garinger (amy.garinger@kimley-horn.com) or Arlene Diaz-Gonzalez (adgonzalez@superioraz.gov) with any questions you might have.

And stay on the lookout for other opportunities and events to be involved in the General Plan throughout 2021!

## US 60 to close overnight July 28 between Miami, Superior; extended closure of US 60 planned for September


US 60 will close between Miami and Superior the night of Wednesday, July 28, as crews pour a portion of the concrete deck on the new Pinto Creek Bridge.

The highway will close to all traffic between 8 p.m. and 4 a.m. as crews work in close proximity to the existing bridge. While US 60 is scheduled to reopen at 4 a.m. Thursday, July 29, drivers should be prepared for lane restrictions and flaggers directing traffic if work is necessary past that time.

With the new bridge nearly complete, the next major step of the \$22.7 million bridge replacement project will be shifting the roadway alignment to the new bridge. The work will occur in September and require a full five-day closure of US 60. ADOT will provide notice of the closure dates when the schedule is confirmed.

When US 60 is closed, traffic will be detoured to SR 177 in Superior and SR 77 in Globe. The detour includes a 10% grade and will significantly increase travel time.

Motorists with a destination between SR 177 and Top-of-the-World to the west of Pinto Creek, or between Miami and Pinto Valley Mine Road east of Pinto Creek, will be allowed to pass during the closure. No vehicles will be allowed between Top-of-the-



Pinto Creek Bridge, the old and the new, side by side.

World and Pinto Valley Mine Road. More information about the project is available at azdot.gov/PintoCreekBridge.

## An Awesome God

e read in Psalm 116:1 & 2 - 'I love the LORD, because He has heard my voice and my supplications. Because He has inclined His ear to me, therefore I will call upon Him as long as I live.'

When life seems to take a wrong turn, we have an advocate in Heaven who stands with us. He hears our cries for help and rescues us. He is for us and not against us, covering us with His awesome love. We do not stand alone – unprotected.

The phrase, 'God is for us, not against us' is so true. We don't simply believe it, it must be lived each day. If we build our life around that concept, we will always be a winner. When we stand with God, losing in no longer an option for us.

David lived that love for the Lord, he also walked in it daily. Life for him wasn't always easy, but when you have



## **PASTOR'S CORNER**

**By Dennis Van Gorp** Family Life Christian Center

learned to walk with God, there is no other acceptable way. Our God is an AWESOME God!